MLN1121 Annual Report

05 JAN 2015 – 04 JAN 2016

Title Holder: Mount Isa Mines Limited

Operator: McArthur River Mining Pty Ltd

Commodities: Zn & Pb

Bauhinia Downs 1:250,000 SE53-3

Borroloola 1:100,000, 6165



Date	15/02/2016
Department, Area	McArthur River Mine Technical Services, Geology Department
Prepared by	Edward Morris

Abstract

The McArthur River mine is one of the world's largest zinc, lead and silver mines, situated approximately 70 kilometres southwest of Borroloola, near the Gulf of Carpentaria in the Northern Territory. It is operated by McArthur River Mining (MRM), a subsidiary of the Swiss mining company Glencore.

Although discovered in 1955, when it was originally named the HYC ("Here's Your Chance") deposit, mining operations did not commence until 1995. MLN1121 encompasses the main pit area of the McArthur River Mine and was granted in 1993. Initially an underground mining operation, the mine transitioned across to an open-cut operation in 2006.

The sediment-hosted stratiform HYC deposit is approximately 1.5km long and 1.0km wide with an average thickness of 55m. The HYC deposit has similarities with ore-bodies at Mount Isa in Queensland.

A Waste Characterisation Drilling Program was undertaken on MLN1121 during the reporting period. Samples were collected from 24 reverse circulation holes that targeted the Upper Breccia Unit, immediately south of the Woyzbun Fault. Analytical results are pending and will become available during the forthcoming period.

Analysis results from the 2014 Waste Characterisation Drilling Program became available during the reporting period and are included in the dataset submitted together with this report.

Contents

Figures	3
Tables	3
Geology	8
Climate	9
Physiography and Hydrology	9
Land Use	10
2014 Waste Characterisation Drilling Program – Analysis	10
2015 UpX Drilling Program	12
Conclusion	14
Figure 1: McArthur River Mine location (Grenfell, 2012)	5 6
Figure 5: Location of holes for the 2015 UpX drill program	
Tables	
Table 1: McArthur River Mineral Leases (Grenfell, 2012)	7
Table 2: MRM 2015 Waste Characterisation diamond drill program summary (with intersect depths sh	nown)
	1/1

Location

The McArthur River Mine is located 70 kilometres south west of the township of Borroloola in the Gulf Region of the Northern Territory, approximately midway between Darwin and Mount Isa (Figure 1).



FIGURE 1: MCARTHUR RIVER MINE LOCATION (GRENFELL, 2012)

The mine site is contained within five contiguous leases (MLN1121, MLN1122, MLN1123, MLN1124 & MLN1125), located on McArthur River Station Pastoral Lease. The bulk of the mine's infrastructure is located on Barney Hill, on the western end of MLN1122. The layouts of the McArthur River Mine Site Leases are shown in Figure 2. Figure 3 displays the MRM pit location relative to the boundaries of MLN1121 through an aerial photography overlay.

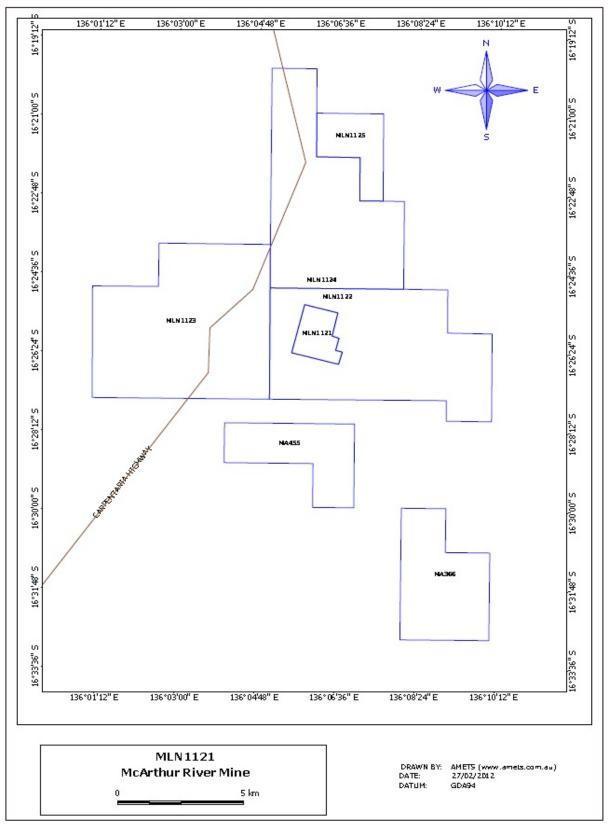


FIGURE 2: MCARTHUR RIVER MINING MINERAL LEASES (GRENFELL, 2012)

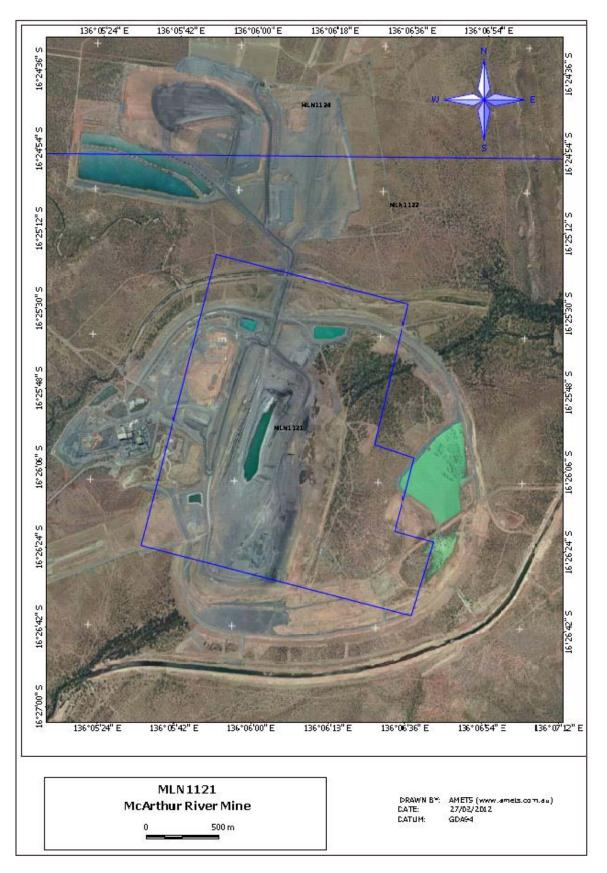


FIGURE 3: MLN1121 WITH AERIAL PHOTOGRAPH BACKDROP (GRENFELL, 2012)

TABLE 1: MCARTHUR RIVER MINERAL LEASES (GRENFELL, 2012)

Lease Type	Name	Lease Number	Owner	Date Granted	Expiry Date
MLN	НҮС	MLN1121	McArthur River Mine	5/01/1993	4/01/2043
MLN	GLYDE	MLN1122	McArthur River Mine	5/01/1993	4/01/2043
MLN	BUFFALO	MLN1123	McArthur River Mine	5/01/1993	4/01/2043
MLN	EMU	MLN1124	McArthur River Mine	5/01/1993	4/01/2043
MLN	EMU EAST	MLN1125	McArthur River Mine	5/01/1993	4/01/2043
MLN	BING BONG PORT	MLN1126	McArthur River Mine	5/01/1993	4/01/2043

The orebody, named Here's Your Chance (HYC) on MLN1121, was discovered by Mount Isa Mines Limited geologists in 1955, but development did not commence until 1995. This gap in time between the deposit's discovery and development resulted from the unusual structure and extensive faulting of the orebodies and the extremely fine-grained nature of the ore, which combined to make commercial exploitation of the resource unfeasible for many years. A number of technological advancements in mining, ore treatment and concentrate transport, were necessary before the project could proceed on an economic basis. Trial work failed to develop an economically viable technique of ore beneficiation in the 1960's and 1970's.

A small decline and pilot plant were constructed on site in 1975, with the consequent preparation of a feasibility study and environmental report in 1979. That study was based on a high-tonnage, open-pit operation. In addition to poor recovery rates, no market existed at that time for the low-grade lead and zinc concentrates produced by the pilot plant. Subsequent metallurgical developments in fine grinding technology and the emergence of a market for high-grade bulk concentrate suitable for feeding Imperial Smelting Process smelters, allowed the project to be re-evaluated in 1989.

Construction of the project commenced in 1994, with the first shipment of concentrate loaded in mid-1995. In 2005, MRM announced its intention to convert the underground Zn-Pb-Ag mine to an open pit operation to enable the mine to continue production. Approval from the NT Government was granted in 2006 and a test pit was developed and later expanded. In March 2007, MRM announced an AUD 50 million expansion of its concentrator to increase its capacity from an annual throughput of 1.8 million tonnes of ore to 2.5 million tonnes.

On 17 December 2008, a decision by the Full Bench of the Australian Federal Court invalidated the original approach granted for the MRM expansion due to a procedural error by the Federal Government. As a result,

all mining and civil works were suspended. MRM resubmitted its application to the Federal Environment Minister shortly after this judgement and on 22 January, the Minister gave preliminary conditional approval for the expansion subject to a 10-day consultation period. Stockpiled ore was processed at the site while mining was suspended but was depleted by 23 January at which time the operation was placed into care and maintenance. On 20 February, the Minister approved MRM's open pit development and operations and mining recommenced.

In March 2011, Xstrata Zinc announced it was investigating an integrated development plan involving its European and Canadian smelters to increase capacity at MRM. The plan would secure the long-term future of the operation in the face of a decline in the traditional international markets for the bulk zinc-lead concentrate produced by the mine.

The MRM Phase 3 Development Project proposes increasing capacity from 2.5 million tonnes of ore per annum to 5.5 million tonnes and increasing production from 360,000 dry metric tonnes to 800,000 dry metric tonnes per annum.

A draft Environmental Impact Statement was lodged in January 2012 followed by a Supplementary EIS in May 2012. On 17 July 2012, the Northern Territory Government released an environmental assessment report which recommended the project can be managed without unacceptable environmental impacts and could proceed subject to commitments on seven operational issues being enforced under an approved Mining Management Plan.

Geology

The McArthur Basin comprises Carpentarian and Adelaidean rocks extending from the Alligator River in the Northern Territory to the Queensland border including the greater part of Arnhem Land and the Gulf of Carpentaria drainage region.

The sediment hosted stratiform HYC deposit has similarities with ore-bodies at Mount Isa and Hilton in Queensland. It is about 1.5km long and 1.0km wide with an average thickness of 55m.

The sediment hosted stratiform HYC deposit occurs near the base of the HYC pyritic shale member, within the Middle Proterozoic McArthur Group. The member comprises a sequence of inter-bedded pyritic bituminous dolomitic siltstones, sedimentary breccias and volcanic tuffs.

The HYC deposit has been folded and eroded along its western margin, which is covered with 30m of soil. The western margin contains the Hinge zone, which is sub-vertical with a strike length of 1.0km and vertical height of 200m. The northern margins inter-finger with sedimentary breccias and the southern margin grades into thinned nodular barren pyritic siltstone. On the eastern margin the ore-body thickens and is folded to form the Lower Fold Zone, which has a strike length of over 600m. The southeastern corner is down faulted 110m by the northeastern trending Woyzbun Fault.

Climate

The climate of the McArthur River region is tropical monsoonal, with a pronounced wet season between December and March and generally dry conditions for the remainder of the year, although a build-up to the wet season with some rain often occurs during November.

Mean annual rainfall for the mine site is 715mm with the area around the port at Bing Bong receiving a mean annual total of 1040mm. Mean annual evaporation varies from 3,000mm at the mine site to around 2,300mm at the coast. Average daily minimum and maximum temperatures for McArthur River are 12°C to 29°C in June whilst in December they range from 25°C to 38°C.

Winds during the dry season blow predominantly from the southeast to south in the morning and change to blow from the east to northeast in the afternoon. During the wet season, there is no predominant wind direction in the morning, whilst in the afternoon winds predominate from the north to east. McArthur River has more calm observations than those in coastal locations (Draft Environmental Impact Statement 1992).

Extreme events include cyclones, floods, droughts and fire. Cyclones are an annual threat to coastal areas in the Gulf region. The McArthur River mine site is outside the cyclone risk area but is affected by the tropical low pressure systems that can result in flooding. Flooding is an annual risk at McArthur River. Gross departures from the normal annual cycle are possible.

Physiography and Hydrology

The mine site is situated adjacent to the McArthur River, in the middle reaches of the river's catchment, between the confluences of the Kilgour and Glyde Rivers. The catchment area of the river above the mine site is approximately 10,000km². The 100 year average recurrence interval (ARI) flood level at the mine site is 39.5 meters. All major infrastructure on the site is located above this level. With the exception of some spring fed tributaries, most of the flow of the McArthur River comes from wet season rains. The river ceases to flow in some dry seasons, and most stretches, particularly in the vicinity of the mine area, can dry to a series of large isolated pools. During the wet season the river can become extremely turbid when in flood. Flow data for the McArthur River in terms of ARI is 7,250 (m³/s) for 1 in 100 year event (RL 40 m), whilst 1,000 (m³/s) for 1 in 2 year event (DEIS, 1992).

The main creek systems which bound the tailings and mine site, are Barney and Surprise Creeks. Barney Creek has a catchment area of 600km² at the mine site. The creeks are dry throughout most of the year. This is particularly the case for Surprise Creek, which has a catchment size of only 85km², and normally flows for only a few days each wet season.

McArthur River mine site has two main aquifers in the immediate vicinity, the alluvial aquifer and the lower fault aquifer. The alluvial aquifer is readily linked to the McArthur River and contains good quality fresh

water. The faults in the dolomite and shales contain groundwater that is linked to the alluvial aquifer in part.

The dominant relief is low escarpments, plateaux and ridges, with limestone or dolomite rocks of Palaeozoic age or older in the western part of the McArthur River catchment upstream of the project site, and sandstone and conglomerate rocks in the eastern sub- catchments, including the Kilgour and Glyde Rivers.

The tailings storage facility is located adjacent to the Carpentaria Highway. This structure stands approximately 10 meters high over 83 hectares. Current disturbance for McArthur River Mining Leases totals 455 hectares, which represents 3.5% of mining lease area.

Land Use

Land use is predominantly cattle grazing on large pastoral properties and the occasional mining activity. Encompassing all mining leases is McArthur River Station, which is 100% owned by Colinta Holdings, an MIM Holdings subsidiary. Other regional pastoral enterprises are owned by private persons, companies, and Aboriginal groups.

McArthur River Station stocks approximately 10,000 head of cattle over 8,000 square kilometres, utilising approximately one third of the area for grazing. Cattle have been excluded from the Barney Hill mining and processing areas.

McArthur River Mine is located in one of the more sparsely populated areas of Northern Australia. Populations of townships fluctuate with people leaving outstations in the wet season.

2014 Waste Characterisation Drilling Program – Analysis Results

Analysis results associated with samples collected from the 2014 drilling program (Figure 4) became available during the reporting period. Acid-base accounting and geochemical results from 380 samples (from 381) were appended to the site database and have been integrated into the geological model. The results are included in the dataset submitted along with this report.

Results from the 2014 drilling program helped to identify further areas of interest that were targeted during the 2015 drilling program (Figure 5).

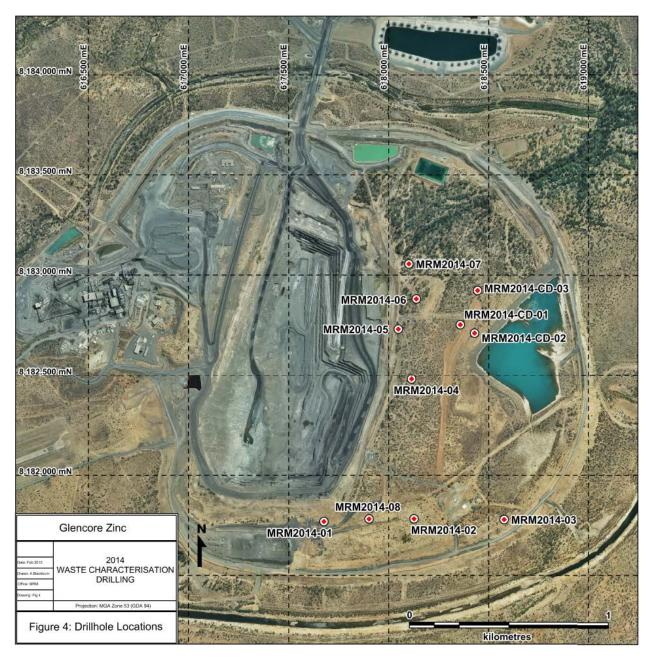


FIGURE 4: 2015 WASTE CHARACTERISATION COLLAR LOCATIONS - PROJECTION MGA ZONE 53 (GDA 94)

2015 Waste Characterisation Drilling Program

The 2015 waste characterisation drilling program was undertaken during the reporting period (Figure 5).

Twenty four reverse circulation (RC) drill holes totalling 2,654 metres targeted a region east of the open pit (Figure 5; Table 2). Two holes (MRM_2015_010 and MRM_2015_016) were abandoned due to the collapse of the collar and bogged rods resulting in these holes not achieving drill hole design.

MRM Geologists collected 3-5 kg samples from 5 metre intervals and submitted samples to an external laboratory for acid-base accounting and geochemical analysis. Five metre intervals that crossed important geological boundaries were sampled at 1 metre intervals to enable interpretation at greater resolution.

A total of 730 samples (including QAQC samples) were dispatched to an external laboratory during the reporting period and results are expected to become available during the forthcoming period.

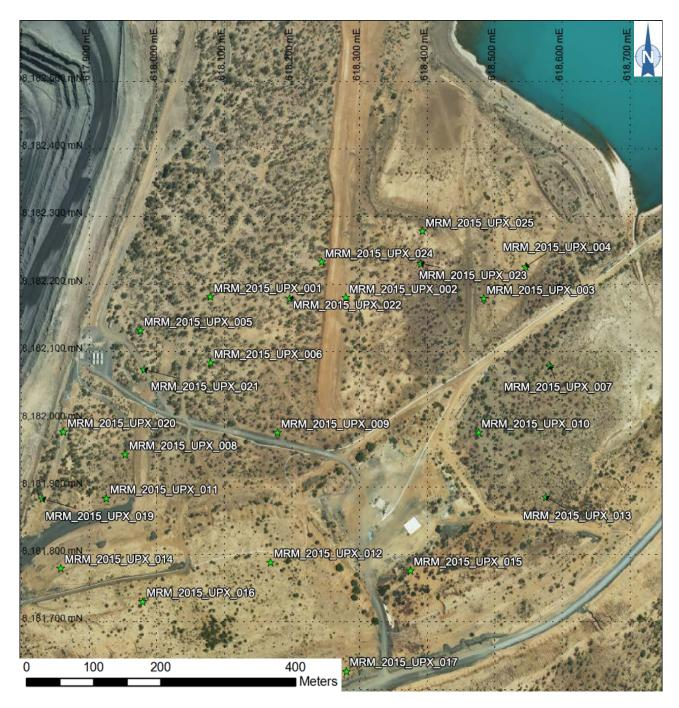


FIGURE 5: 2015 WASTE CHARACTERISATION COLLAR LOCATIONS - PROJECTION MGA ZONE 53 (GDA 94)

 $TABLE\ 2: MRM\ 2015\ WASTE\ CHARACTERISATION\ DIAMOND\ DRILL\ PROGRAM\ SUMMARY\ (COORDS\ IN\ MGA\ 94)$

Hole_ID	Easting	Northing	Elevation	Dip	Azimuth	Total depth
MRM_2015_UPX_001	618079.03	8182181.66	30.76	-90	0	50
MRM_2015_UPX_002	618279.62	8182180.60	32.55	-90	0	91
MRM_2015_UPX_003	618483.76	8182179.31	33.04	-90	0	85
MRM_2015_UPX_004	618545.78	8182225.58	33.32	-90	0	49
MRM_2015_UPX_005	617975.70	8182131.80	31.52	-90	0	100
MRM_2015_UPX_006	618079.48	8182083.87	31.11	-90	0	126
MRM_2015_UPX_007	618581.77	8182078.84	34.54	-90	0	59
MRM_2015_UPX_008	617953.15	8181948.30	32.70	-90	0	160
MRM_2015_UPX_009	618178.60	8181980.61	33.93	-90	0	201
MRM_2015_UPX_010	618476.10	8181980.71	36.13	-90	0	108
MRM_2015_UPX_011	617925.13	8181883.17	32.26	-90	0	163
MRM_2015_UPX_012	618168.21	8181788.39	39.71	-90	0	199
MRM_2015_UPX_013	618575.48	8181885.25	35.64	-90	0	110
MRM_2015_UPX_014	617858.00	8181779.76	39.19	-90	0	156
MRM_2015_UPX_015	618375.55	8181776.14	36.16	-90	0	188
MRM_2015_UPX_016	617979.13	8181730.27	38.87	-90	0	80
MRM_2015_UPX_017	618280.67	8181627.12	43.60	-90	0	120
MRM_2015_UPX_019	617830.60	8181882.62	31.42	-90	0	114
MRM_2015_UPX_020	617861.91	8181981.57	30.53	-90	0	100
MRM_2015_UPX_021	617981.57	8182073.82	32.20	-90	0	120
MRM_2015_UPX_022	618196.65	8182178.99	30.86	-90	0	75
MRM_2015_UPX_023	618390.66	8182230.45	34.08	-90	0	90
MRM_2015_UPX_024	618243.96	8182233.34	31.49	-90	0	60
MRM_2015_UPX_025	618393.07	8182279.04	34.10	-90	0	50

Conclusion

The 2015 Waste Characterisation Drilling Program comprised 2,654 metres of RC drilling. As results become available they will be appended to the site geological database enabling new interpretations to be generated and integrated with the geological model.

References

Grenfell, Karissa McArthur River Mining Pty, Ltd., "MLN1121 Annual_Report", 9 March 2012, Statutory Annual Report

This document and its content are the copyright of McArthur River Mining Pty Ltd. The document has been written by McArthur River Mining Pty Ltd for submission to the Northern Territory Department of Mines and Energy as part of the tenement reporting requirements as per the Minerals Titles Act (NT). Any information included in the report that originates from historical reports or other sources is listed in the "References" section at the end of the document. All relevant authorisations and consents have been obtained.

McArthur River Mining Pty Ltd authorises the department to copy and distribute the report and associated data.





Post Office Box 36821· Winnellie · Northern Territory 0821 · Australia 34a Bishop Street · Darwin · Northern Territory 0820 · Australia Tel +61 8 8975 8179 · Fax +61 8 8795 8170 · Web www.mcarthurrivermine.com.au